# Trinity Pro Cameras

Sophisticated cameras
Easy swapping and access to data



## Sony RX1 RII RGB Camera

The Sony RX1 RII meets the highest demands for RGB image quality and resolution in everyday surveying and monitoring applications, especially in the mining, civil survey, and agriculture sector.



With its resolution of 42.4 megapixels, the Sony RX1RII is ideal for all applications where the highest requirements are placed on the images. The output possibilities vary from precise data sets like digital ortho photos (DOP),

digital terrain models (DTM), digital surface models (DSM), high-resolution point clouds and detailed 3D models.

#### Sony RX1 RII **Technical Specification**



Sensor resolution **GSD** Trigger interval Sensor type Sensor format Sensor size Payload weight RTF Storage

42.4 MP (7952 × 5304 px) 1.29 cm @100m AGL 1.4 seconds **CMOS** Full frame 35.9 mm × 24.0 mm f=35 mm, F2.0 693,7 g SD-Card (internal slot)

#### Sample Data



**FLIGHT ALTITUDE** 120 m | 393 ft AGL



**FLIGHT SPEED** 17 m/s



1.55 cm/px









# Oblique D2M Five-lens RGB Camera

The Oblique D2M is a powerful oblique imaging system consisting of five high-resolution multidirectional cameras, making it the ideal tool for large scale 3D photogrammetry.



A fast trigger interval along with custom high-speed storage provides class-leading time efficiency without compromising data quality. The payload combines four oblique and one NADIR camera to capture complex geometries with ease.

This ensures remarkable detail even on slanted surfaces and makes Oblique D2M destined for 3D mesh generation of high-rise areas, industrial environments, archaeological sites and alike.

#### Oblique D2M **Technical Specification**



**GSD** Cameras Sensor resolution Total resolution Trigger interval Sensor type Sensor format Sensor size Focal length Payload weight RTF Flight time Storage

1.50 cm @100m AGL 1 x NADIR, 4 x oblique 26 MP (6252 x 4168 px) 130 MP ≥ 0.8 seconds **CMOS** APS-C 23.5 x 15.6 mm 25 mm NADIR, 35 mm (oblique) 60 minutes

High speed data storage device (640 GB)

#### Sample Data



**FLIGHT ALTITUDE** 120 m | 393 ft AGL



**FLIGHT SPEED** 17 m/s



1.8 cm/px







# Qube 240

#### LiDAR Scanner

The Qube 240 is a geomatics grade LiDAR providing essential information by generating an accurate point cloud of the processed environment through 240,000 distance measurements per second.



The Qube 240 produces outstanding absolute accuracy that is achieved with the help of the integrated Applanix APX15 INS. It generates precise, three-dimensional information about the shape of the earth and its surface characteristics, which is crucial for example for mine operators when calculating stock volumes,

for energy companies when inspecting power lines, elevation models of ground under dense vegetation, or for feed biomass calculation. LiDAR technology allows for mapping infrastructure and surveying large areas also at night.

#### **Qube 240 Technical Specification**



Wavelength Maximum altitude Suggested altitude Precision Accuracy Scanner field of view Shots per second Point density @100 m Multi-echo technology Payload weight RTF Flight time

905 nm 140 m AGL 100 m AGL 1.8 - 2.5 cm\* < 3 cm\*\* 70° 240,000 50 - 100 points/m<sup>2</sup> up to 3 echoes per shot 948,7 g

60 minutes

- Class 1 (Eye Safe)
- Applanix POSPacTM UAV, GNSS and INS software for PPK (license for one year included)
- YellowScan Cloudstation Software to generate survey grade LAS files (license must be bought separately)
- \* Precision, also called reproducibility or repeatability, accounts for the variation in successive measurements taken on the same target.
- \*\*Accuracy is the degree of conformity of a measured position to its actual (true) value.

#### Sample Data



**FLIGHT ALTITUDE** 80 m | 262 ft AGL

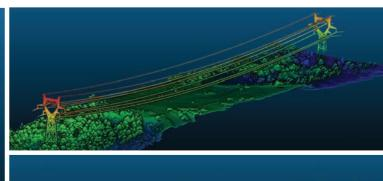


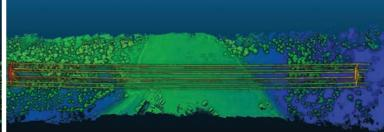
**FLIGHT SPEED** 18 m/s



**GSD** 118 pts/sqm









# MicaSense RedEdge-P

#### RGB and Multispectral Data

The RedEdge-P is the ultimate premium solution for high-res RGB and multispectral data applicable for agriculture, forestry, environmental monitoring and more.



The RedEdge-P is the premium multispectral camera for general plant health monitoring plus plant counting, early weed detection and other tasks requiring machine learning. With pan-sharpening.

#### RedEdge-P Technical Specification

Sensor resolution 1456 x 1088 (1.6MP per MS band), 2464 x 2056 (5.1MP panchromatic band)

Wavelength Blue (475 nm center, 32 nm bandwidth), Green (560 nm center, 27 nm bandwidth),

Red (668 nm center, 14 nm bandwidth), RedEdge (717 nm center, 12 nm bandwidth),

near-IR (842 nm center, 57 nm bandwidth)
5.1 MP (global shutter, aligned with all bands)\*

7.7 cm per pixel (per MS band) at 120m (393 ft) AGL 3.98 cm per pixel

(panchromatic band) at 120m (393 ft) AGL

Trigger interval 0.8 seconds

Interfaces 3 configurable GPIO / select from trigger input, PPS input, PPS output, and top of

frame signals. Host virtual button. USB 2.0 port for WiFi. Serial. 10/100/1000 Ethernet.

Field of view 50° HFOV x 38° VFOV (MS), 44° HFOV x 38° VFOV (PAN)

Storage CFexpress Card

Payload weight RTF 503,7 g

Dimensions 8.9 x 7.0 x 6.7 cm (3.5in x 2.8in x 2.6in)

External Power 7.0 V - 25.2 V

Power input 5.5/7.0/10W (standby, average, peak)

RGB color output

**GSD** 

#### Sample Data



FLIGHT ALTITUDE 120 m | 393 ft AGL



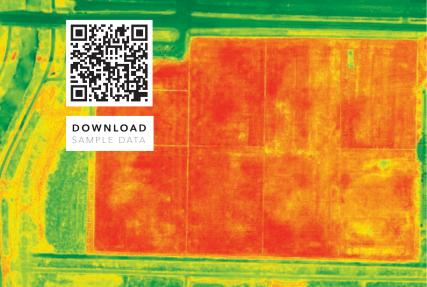
**FLIGHT SPEED** 17 m/s




**GSD** 4.01 cm/px









<sup>\*</sup>with appropriate post-processing



### MicaSense Altum-PT

#### RGB, Multispectral and Thermal Camera

The Altum-PT is the best-in-class multispectral camera with synchronized thermal images applicable for production agriculture, phenotyping, and environmental monitoring.



The MicaSense Altum-PT captures synchronized multispectral, thermal, and panchromatic data for pixel-aligned outputs at incredibly high resolutions for advanced vegetation research applications.

These comprise plant health monitoring from early emergence and on, with thermal for water stress and irrigation system monitoring as well.

#### Altum-PT Technical Specification

Sensor resolution 2064 x 1544 (3.2MP per MS band), 4112 x 3008 (12MP per PAN band)

320 × 256 thermal infrared

Spectral Bands Blue (475 nm center, 32 nm bandwidth), Green (560 nm center, 27 nm bandwidth),

Red (668 nm center, 14 nm bandwidth), Red Edge (717 nm center, 12 nm

bandwidth), NIR 842 nm center, 57 nm bandwidth)

RGB color output 12.4 MP (global shutter, aligned with all bands)

Thermal FLIR LWIR thermal infrared 7.5-13.5um radiometrically calibrated

Multispectral GSD 5.28 cm per pixel at 120 m (per multispectral band)

Thermal GSD 33.5 cm per pixel at 120 m Panchromatic GSD 2.49 cm per pixel at 120 m

Trigger interval 1.0 seconds

Interfaces 3 configurable GPIO: select from trigger input, PPS input, PPS output, and top of

frame signals. Host virtual button. USB 2.0 port for WiFi. Serial. 10/100/1000

Ethernet.

Field of view 50° HFOV x 38° VFOV (multispectral) 46° HFOV x 35° VFOV (panchromatic)

48° x 39° (thermal)

Storage CFexpress Card

Payload weight RTF 733,7 g Flight time 60min

Dimensions 11.0 x 8.0 x 6.9 cm (4.3 in x 3.1 in x 2.7 in)

External Power 7.0 V - 25.2 V

Power Input 5.5/7.0/10W (standby, average, peak)

#### Sample Data



**FLIGHT ALTITUDE** 60 m | 197 ft AGL



FLIGHT SPEED 17 m/s



**GSD** 1.27 cm/px

